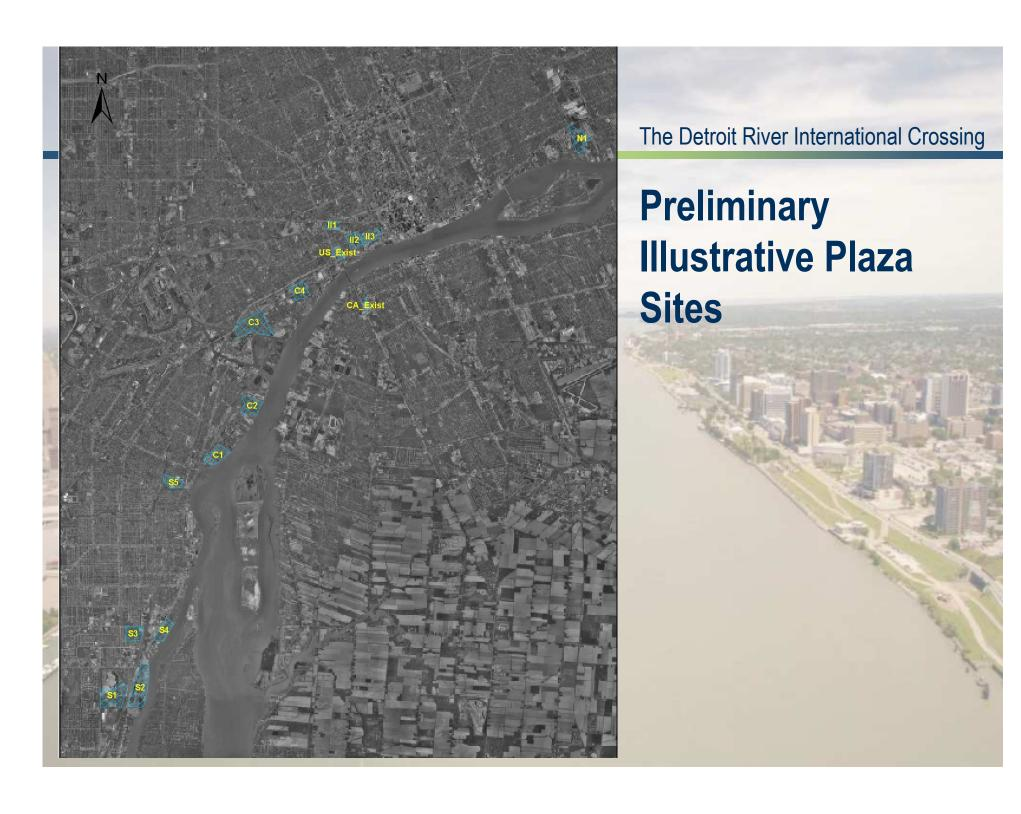
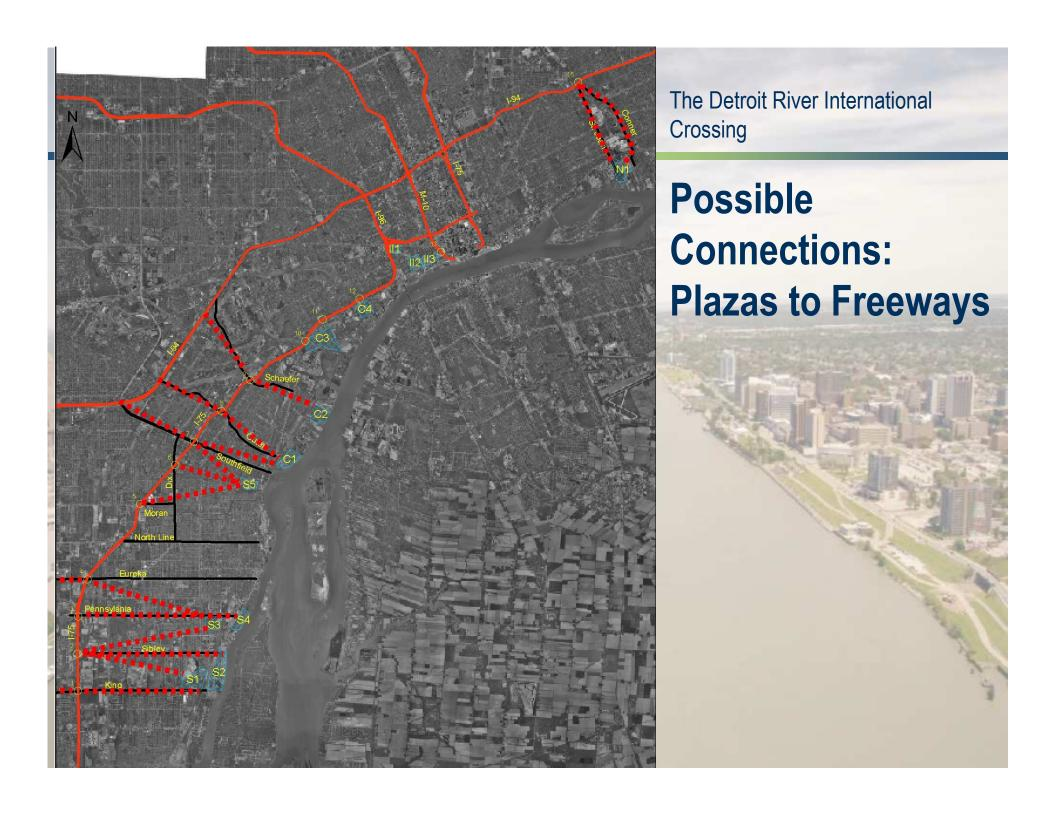
The Detroit River International Crossing Study



The Detroit River International Crossing Steps in Process

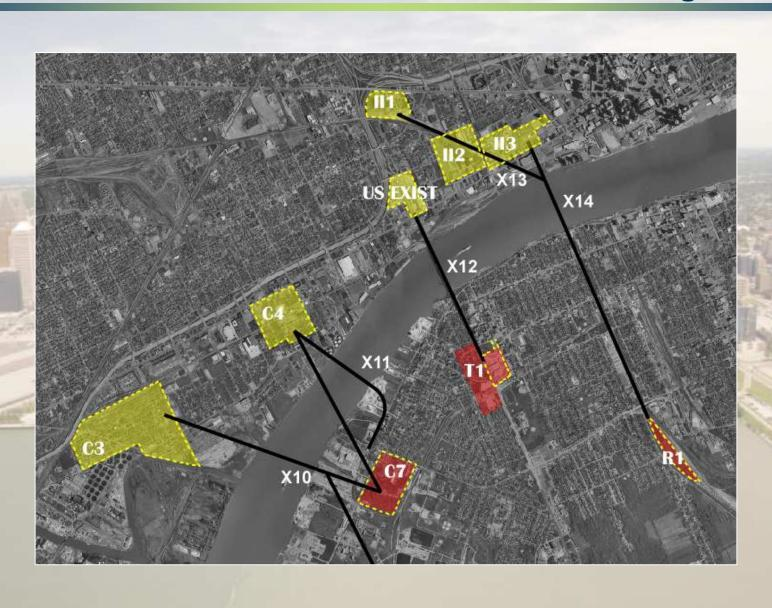
- Locate Plazas
- Connect Plazas to Freeways
- Connect Plazas with River Crossings





The Detroit River International Crossing

Illustrative I-96/I-75 Corridor Crossing



The Detroit River International Crossing

Illustrative Southern Corridor Crossing



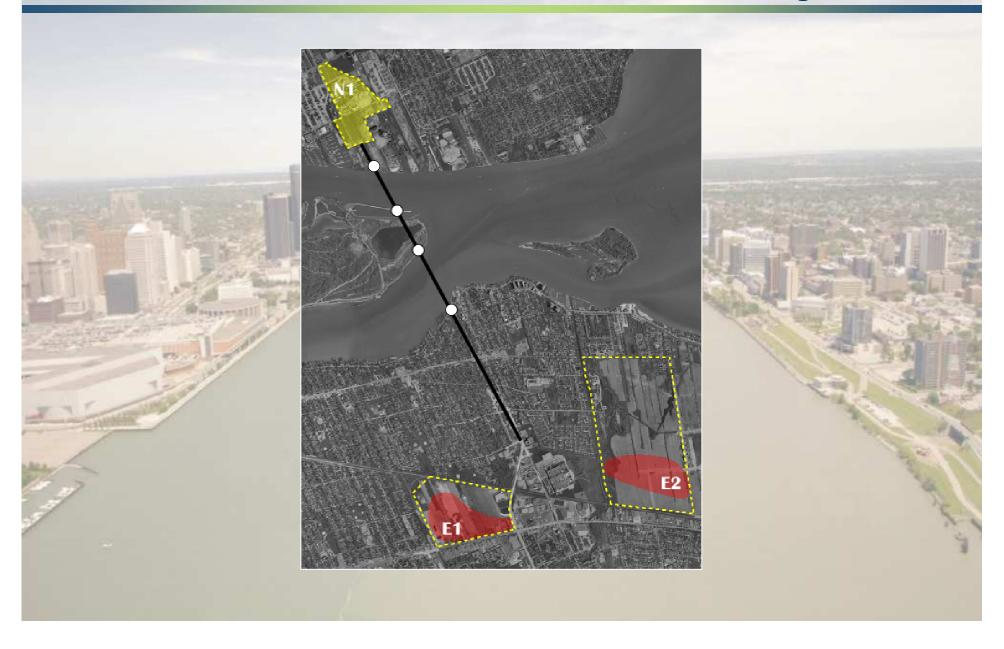
The Detroit River International Crossing

Illustrative Central Corridor Crossing

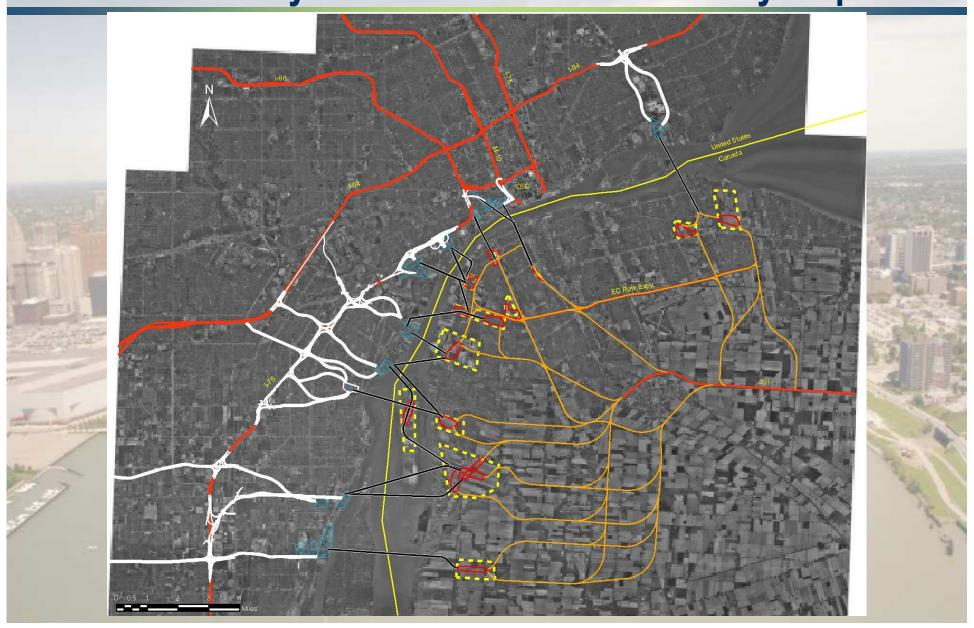




Illustrative Eastern Corridor Crossing



The Detroit River International Crossing Preliminary Illustrative Alternatives Key Map




Bridge Types

- Suspension Bridges
 - Main spans over 1,500 ft
 - Tacoma Narrows Bridge 2,800 ft



Bridge Types

- Cable Stay Bridges
 - Main spans up to 1,500 ft
 - Greenville Mississippi River Bridge 1,300 ft

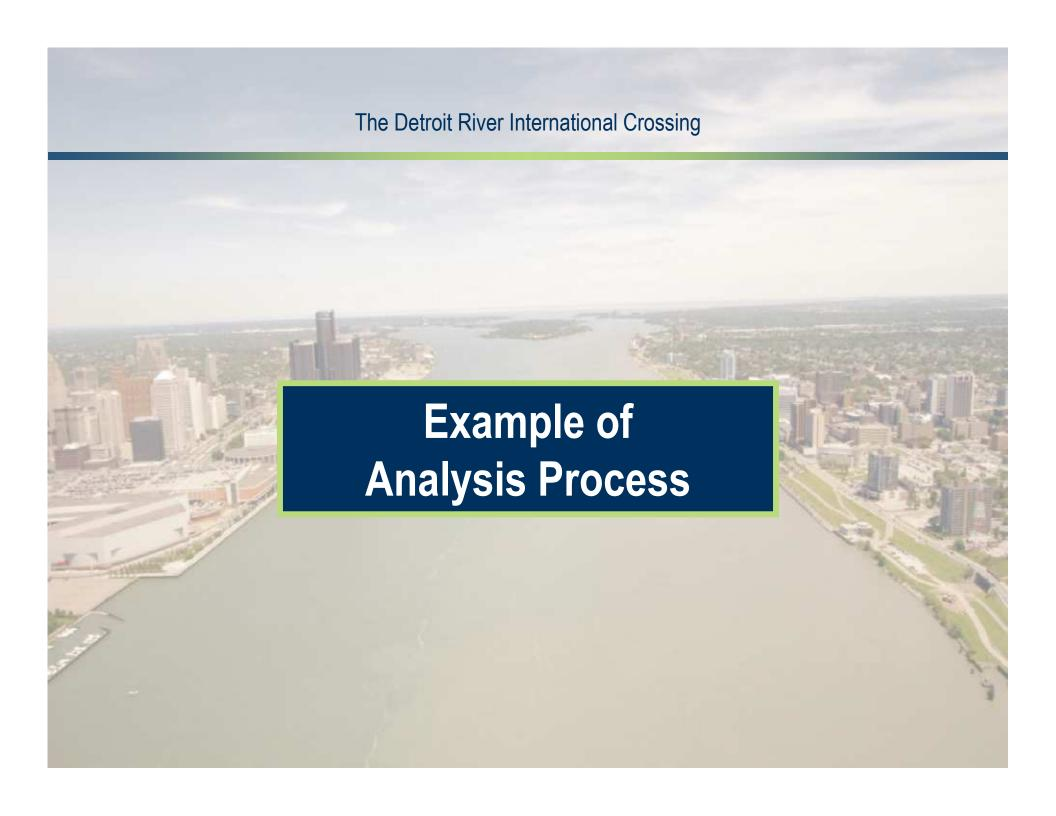


Tunnel Types

- Soft Ground Bored Tunnels
- Rock Bored Tunnels
- Cut/Cover Submerged
- Mined (Drill and Blast)
- Construction
 - ✓ Bored tunnels in soft ground up to 80 ft/day
 - ✓ Bored tunnels in hard rock up to 30 ft/day
- Cost
 - ✓ Comparable to very long span bridges
 - ✓ \$160 \$240 U.S. million/mile

Crossing Feasibility Summary

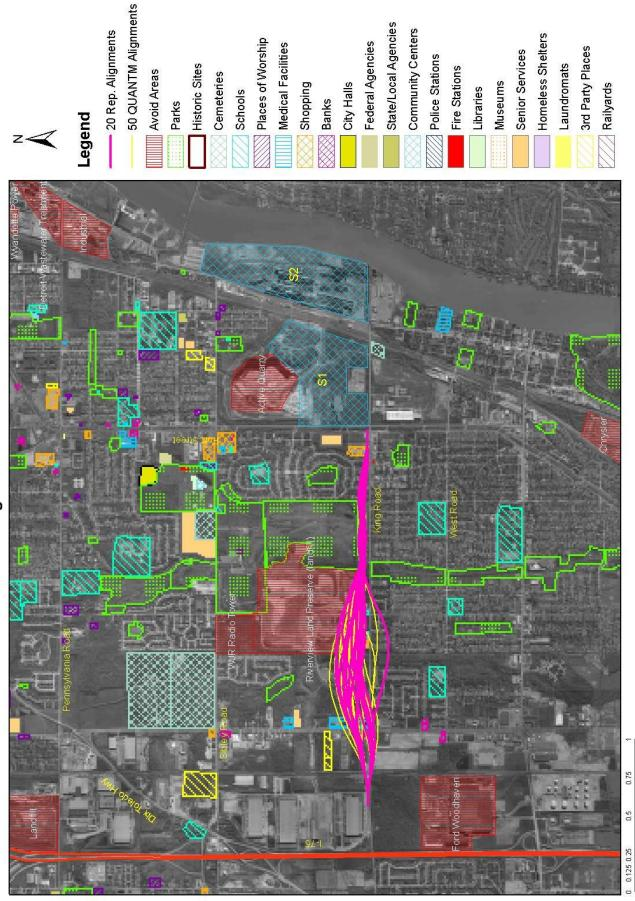
	Location	South			
	Type	Grosse Ile	Fighting Island	Central	East
A COLUMN TOWNS	Soft Ground Bored Tunnel	No	No	Yes	Yes
THE DESTROY	Rock Bored Tunnel	No	No	No	No
	Submerged Tunnel	No	No	No	No
A.C. C.	Bridge	Yes	Yes	Yes	Yes



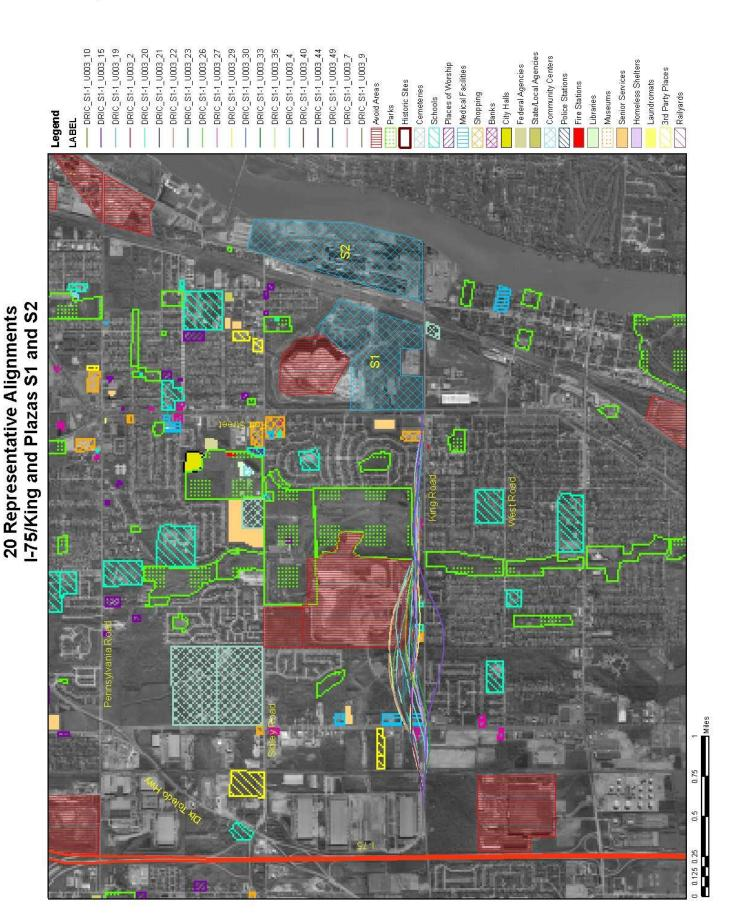
50 QUANTM Alignments I-75/King and Plazas S1 and S2



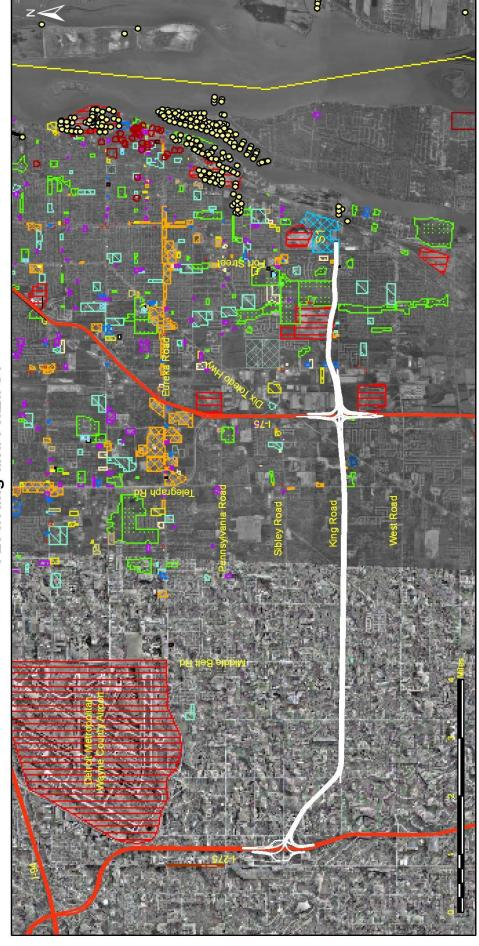
20 Representative Alignments I-75/King and Plazas S1 and S2

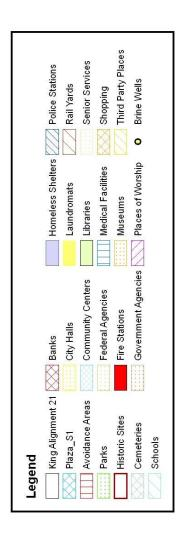




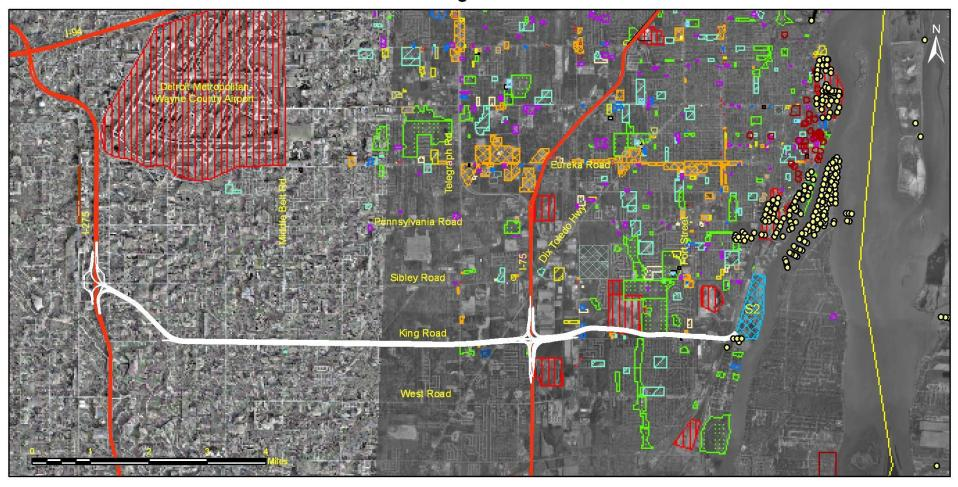



Illustrative Alternative: Alignment 21 I-275/King and Plaza S1





Illustrative Alternative: Alignment 21 I-275/King and Plaza S2

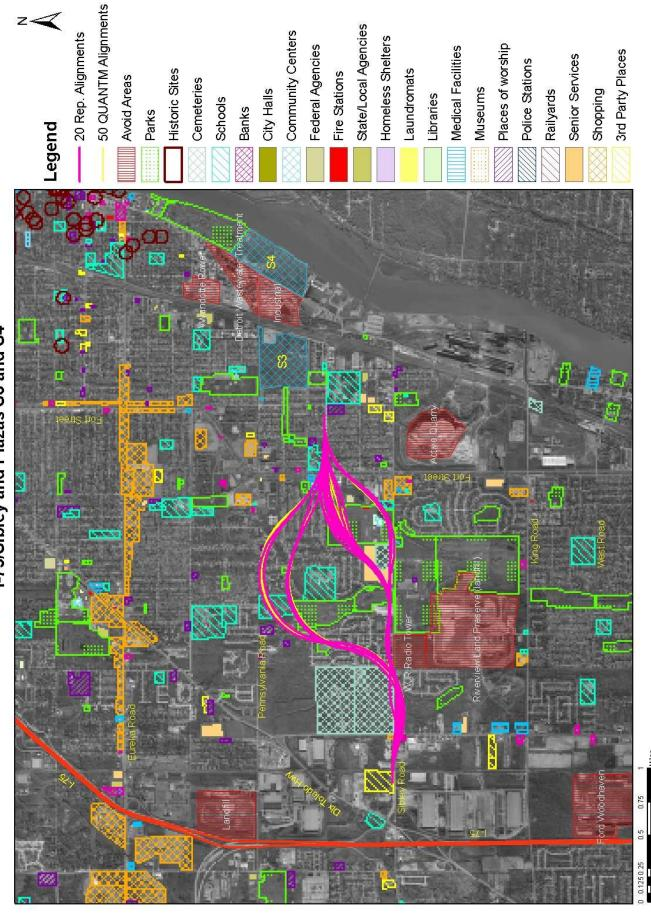




50 QUANTM Alignments State/Local Agencies 20 Rep. Alignments Community Centers Homeless Shelters Places of worship Federal Agencies Medical Facilities 3rd Party Places Senior Services Police Stations Historic Sites Laundromats Fire Stations Avoid Areas Cemeteries Museums City Halls Railyards Shopping Libraries Schools Parks Banks

20 Representative Alignments I-75/Sibley and Plazas S1 and S2

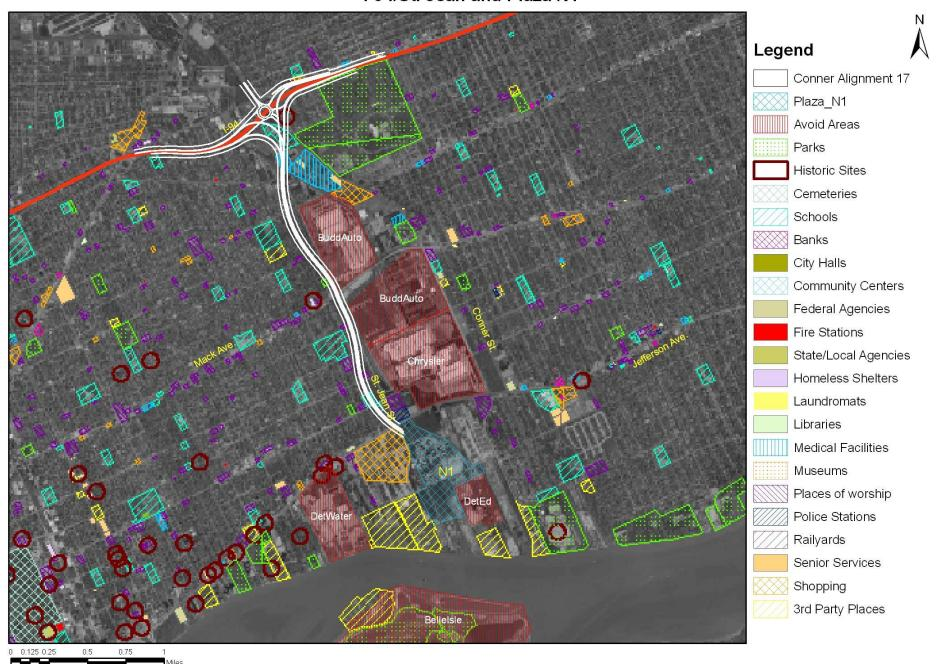
20 Representative Alignments I-75/Sibley and Plazas S3 and S4



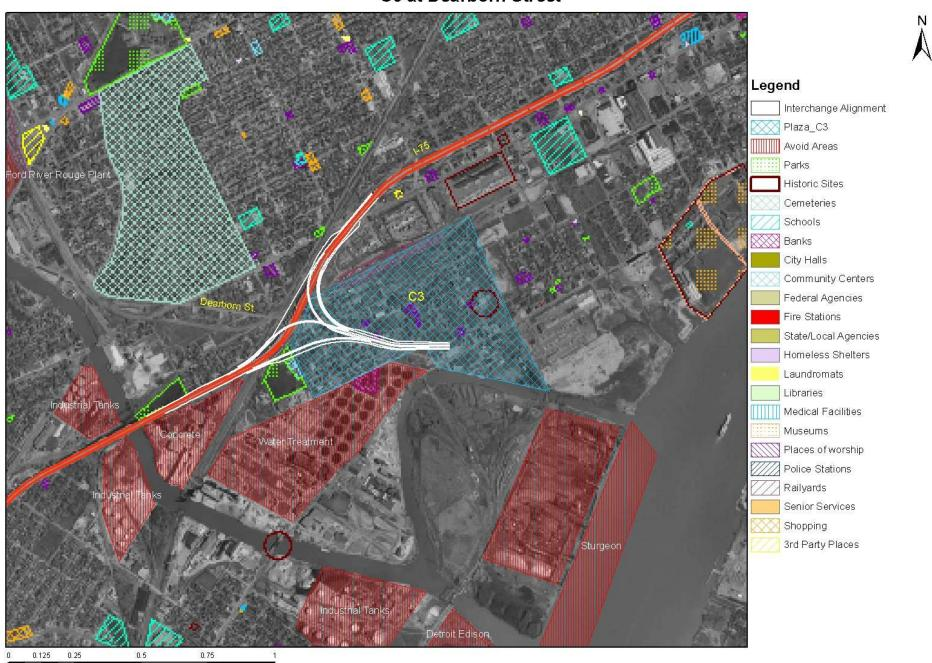
Conner Alignment 21 State/Local Agencies Community Centers Homeless Shelters Federal Agencies Places of worship Medical Facilities 3rd Party Places Senior Services Police Stations Historic Sites Laundromats Fire Stations Avoid Areas Cemeteries Museums Railyards Plaza_N1 City Halls Shopping Libraries Schools Parks Banks Legend

Illustrative Alternative: Alignment 21 I-94/Conner East and Plaza N1

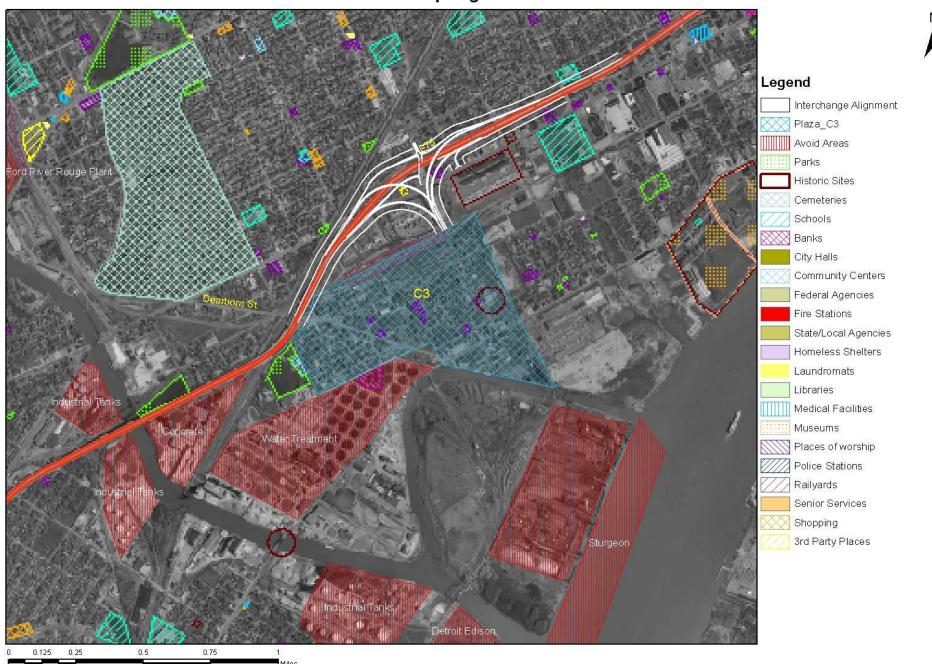
Illustrative Alternative: Alignment 17 I-94/St. Jean and Plaza N1



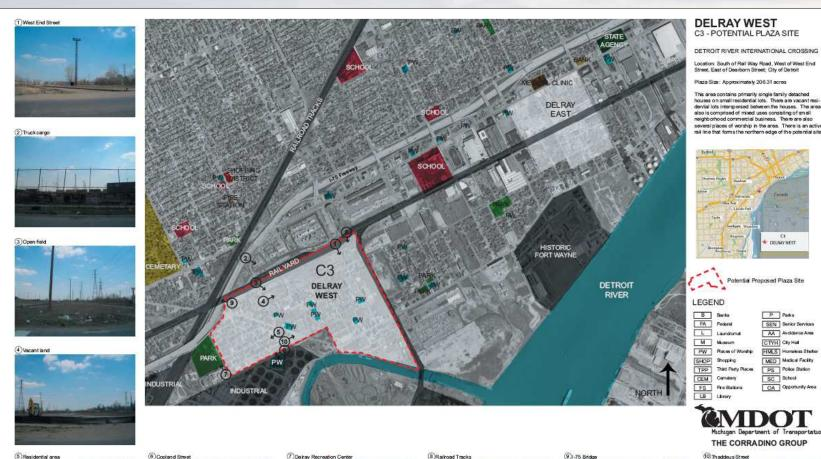
Illustrative Alternative: Direct Interchange C3 at Dearborn Street



Illustrative Alternative: Direct Interchange C3 at Springwells Street



Proposed C3 Plaza Site













This area contains primarily single family detached houses on small residential lots. There are vacant residential lots interpreted between the houses. The area also is completed of more the houses. The area also is completed of more duses consisting of small neighborhood commercial business. There are a disc several places of worthip in the area. There is an active mail into that themselves the critical residential size.





CTYH City Hall

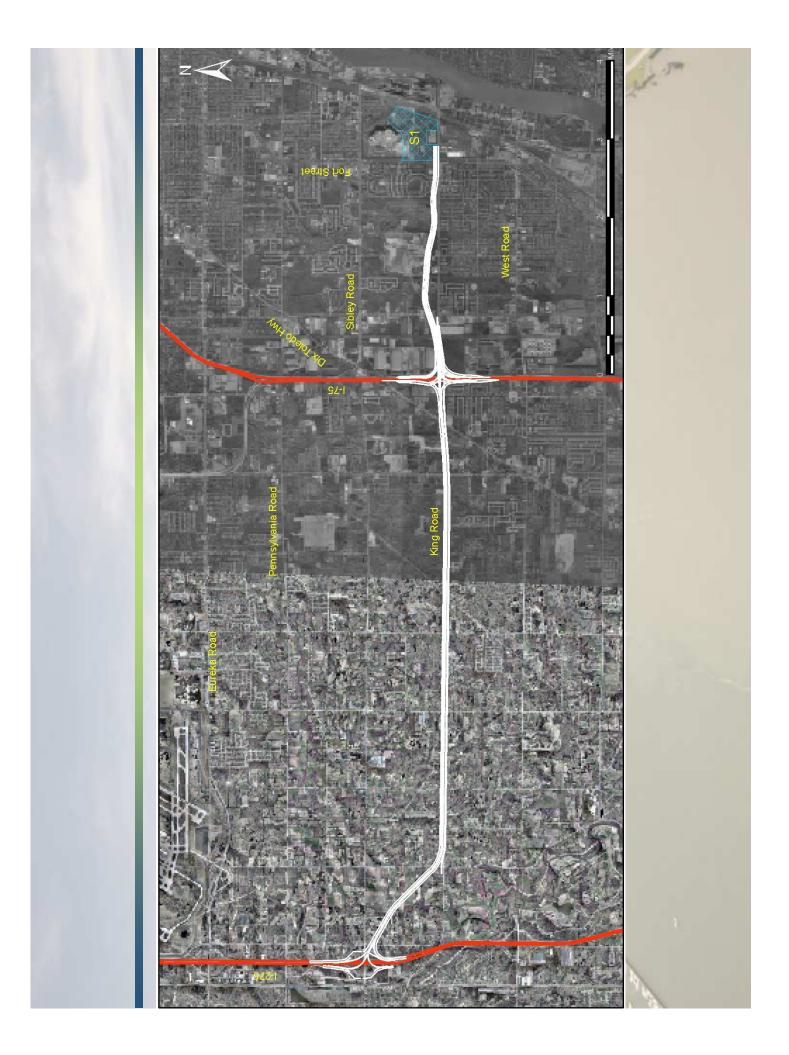
MED Medical Facility PS Police Station

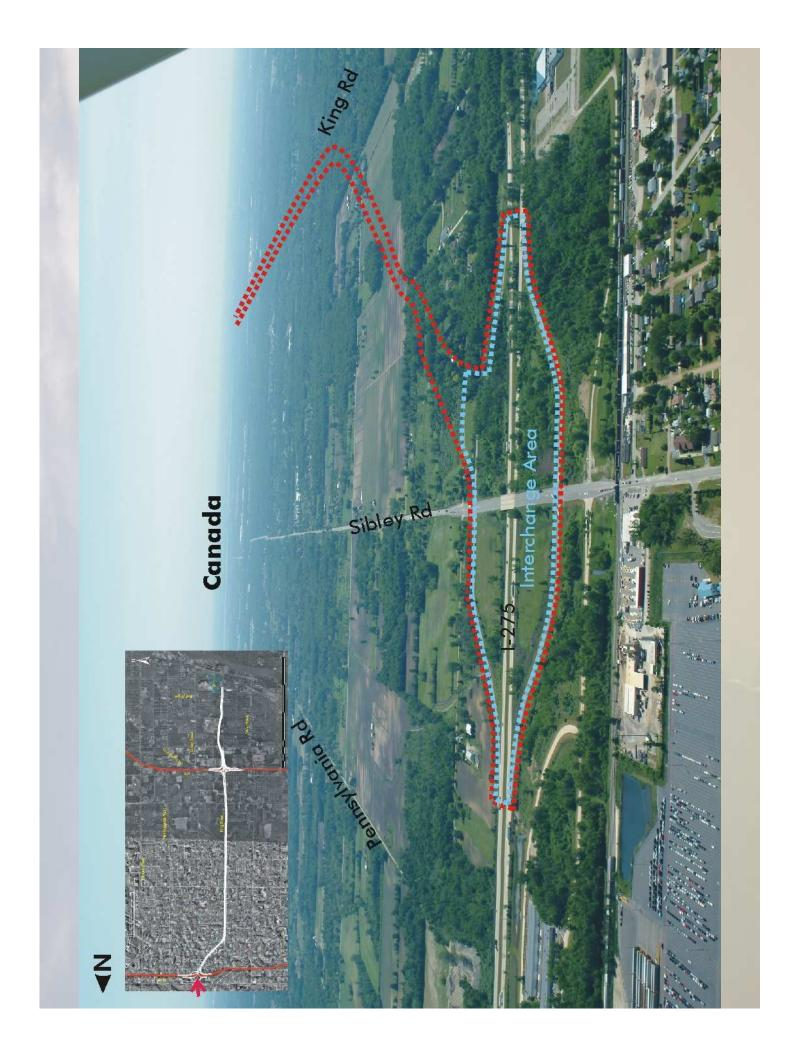


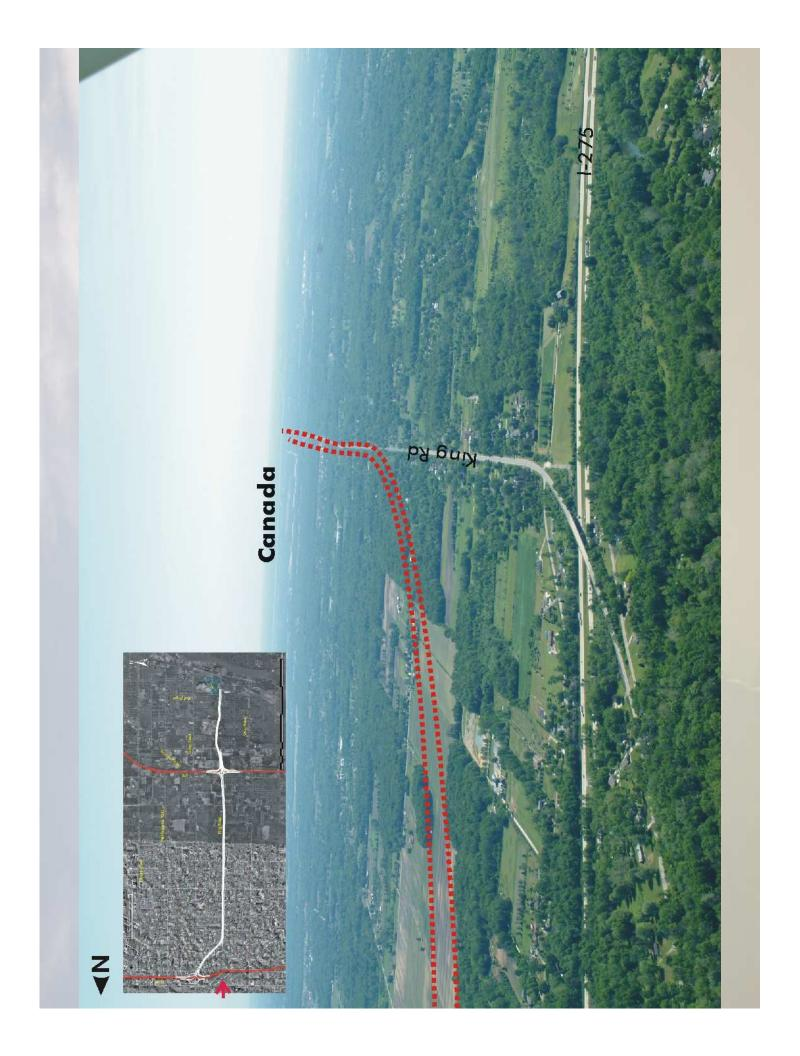
THE CORRADINO GROUP

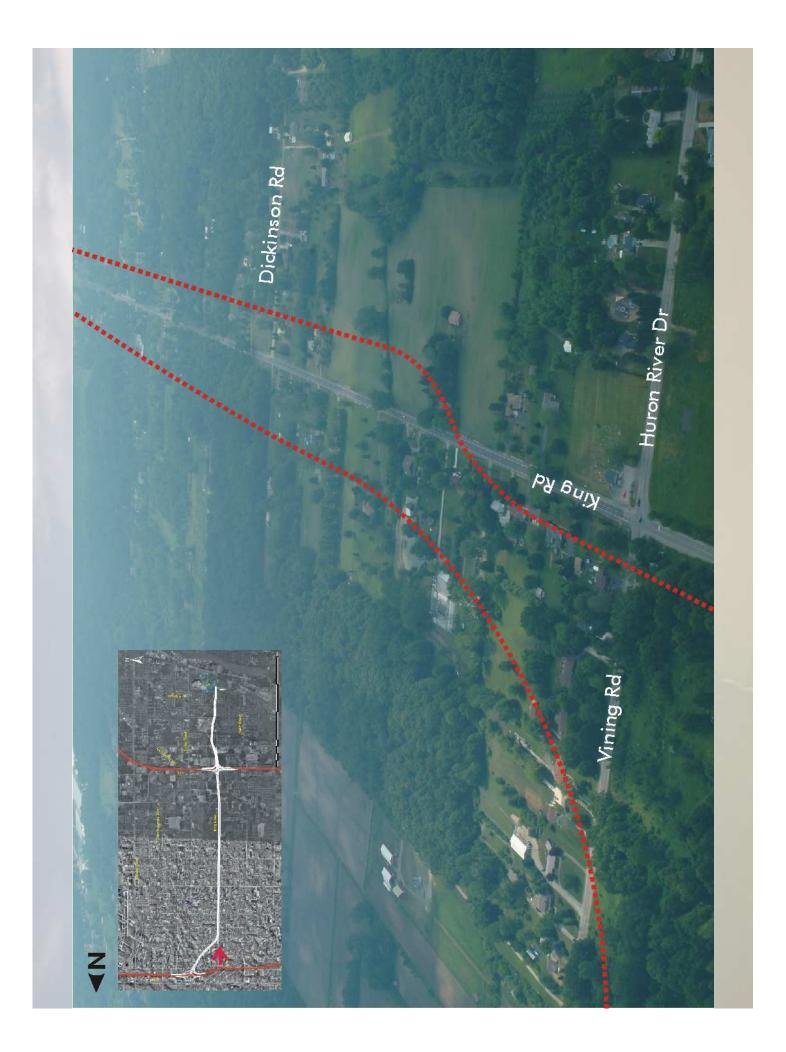





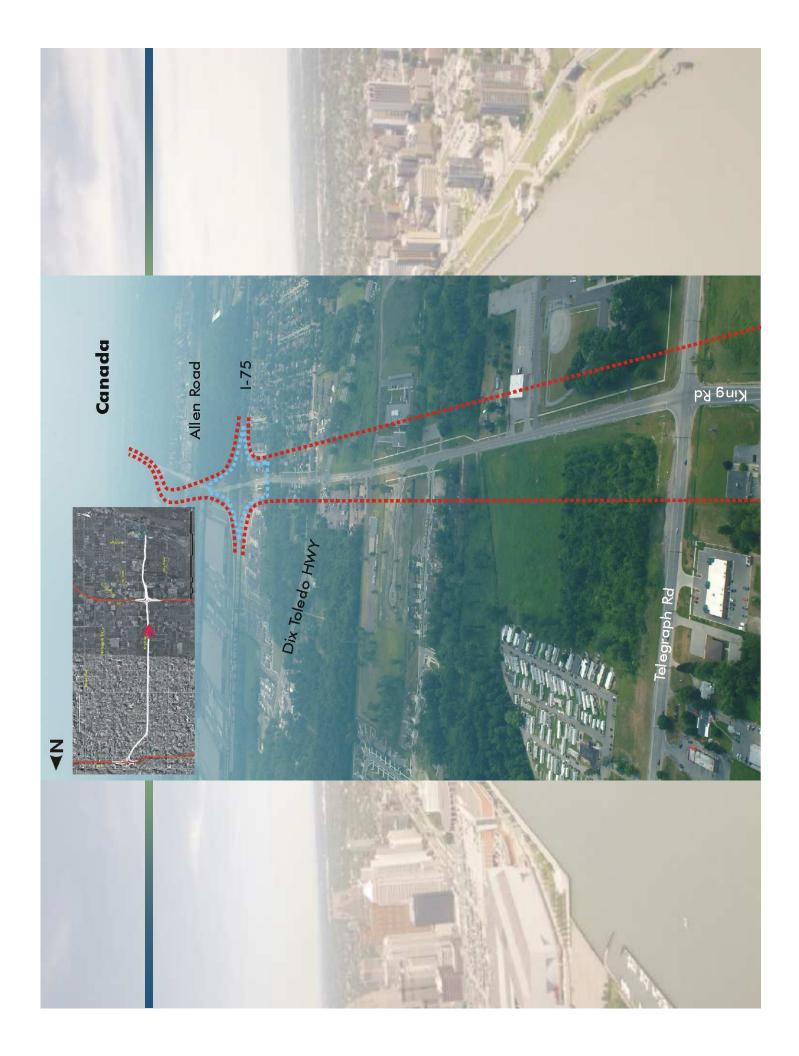










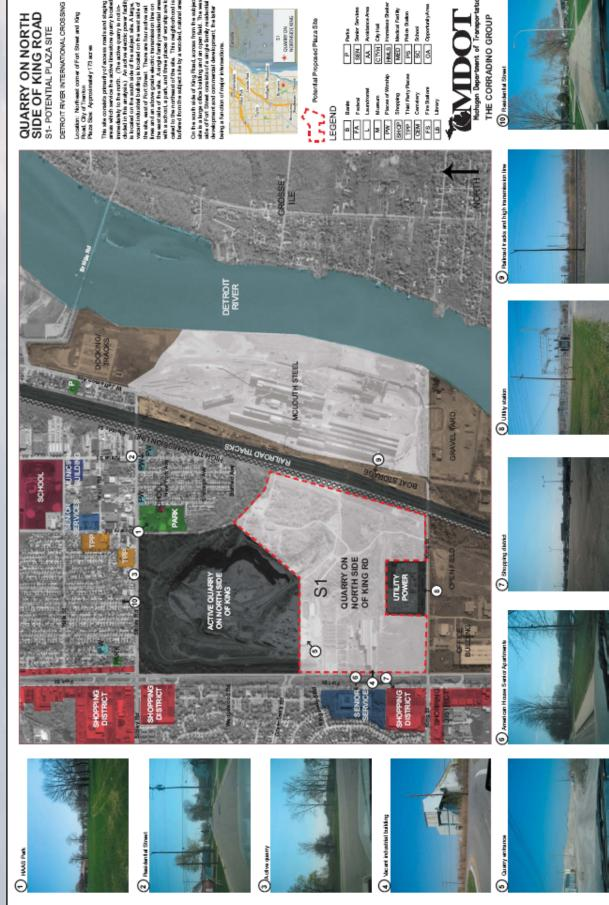












QUARRY ON NORTH SIDE OF KING ROAD S1-POTENTIAL PLAZA SITE











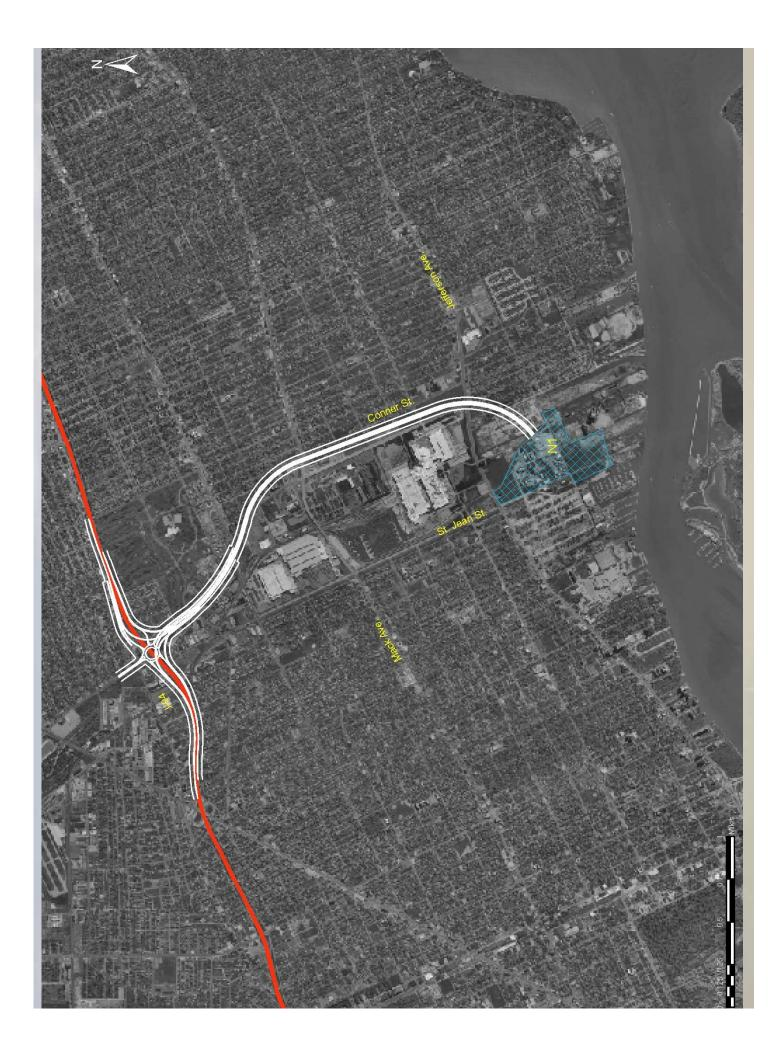


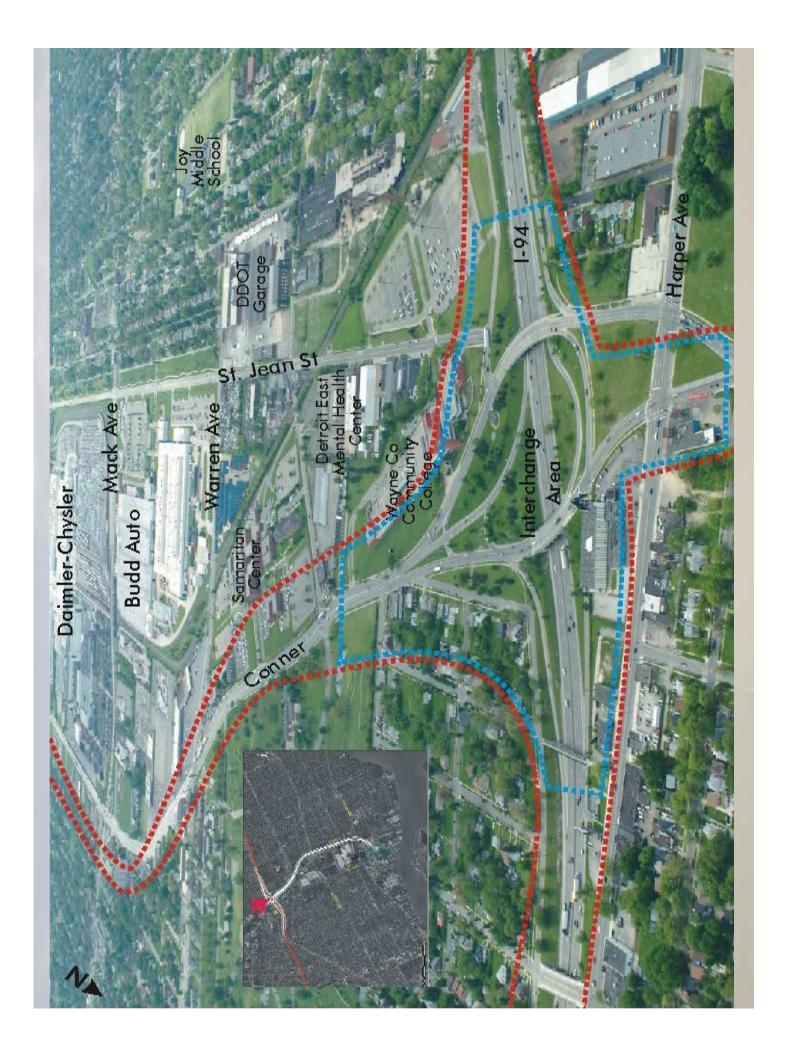


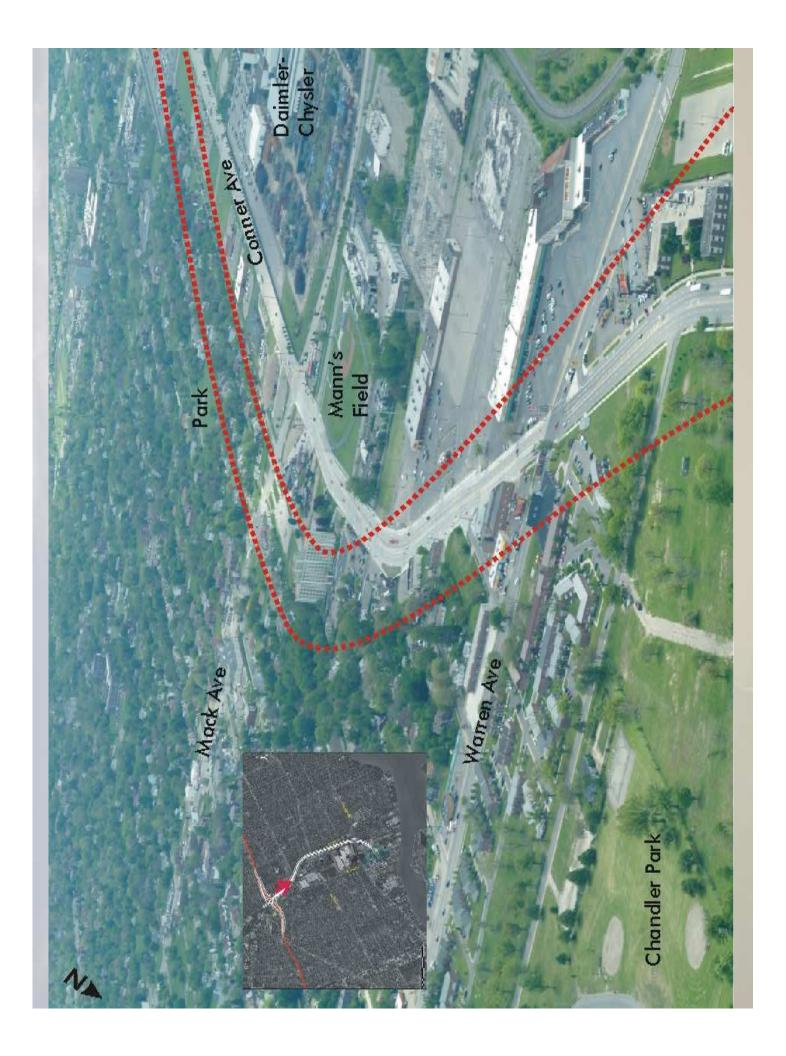





Conner East Illustrative Alternative N1 Connor: I-94 to Plaza







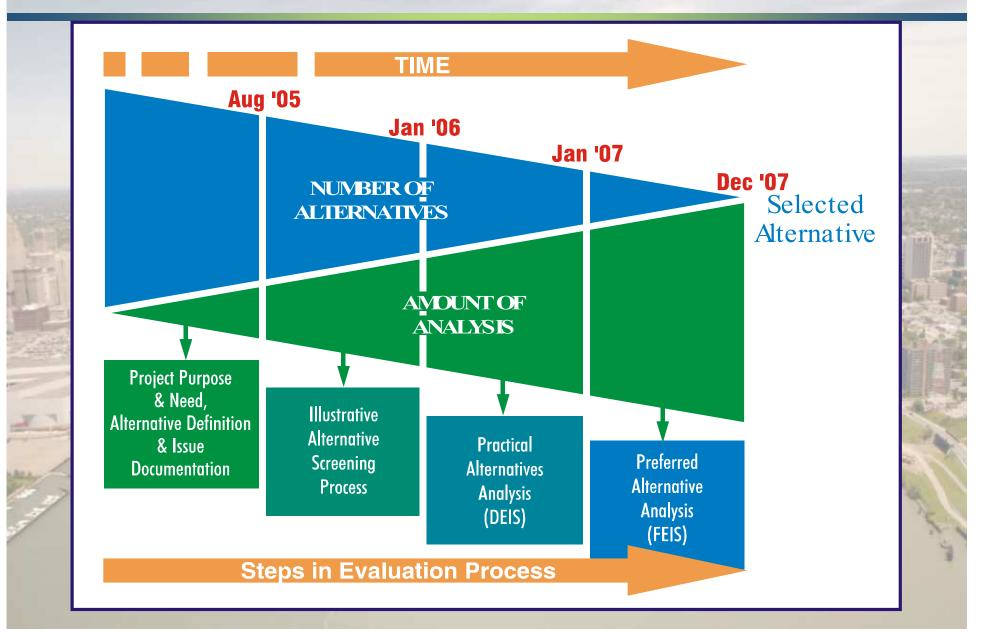






The Detroit River International Crossing

Evaluation Process





EXAMPLE We want to know how you value the seven evaluation factors listed below. To provide us your opinion, please rate them on the scale of "1" through "100", with the highest rating indicating the item you believe is $\underline{most important}$. Draw a line from the dot (*) following each factor on the left, to the scale on the right, to indicate your opinion. When finished, return your form to a project representative, or by email, or by fax at the addresses listed at the bottom of this form. Your opinions will be used to evaluate the impacts of the Illustrative Alternatives of the Detroit River International Crossing Project. In that process the Detroit River International Crossing Partnership must also consider the project's Purpose and Need Statement (attached). Therefore, a proposed river crossing alternative's international and national importance from economic and travel/transportation (including freight) perspectives may be overriding considerations at every Rating Scale **Detroit River International Crossing Project** 8 ಬ Scoring Form — Evaluation Factors www.partnershipborderstudy.com Hotline: 800.900.2649 Fax: 248.799.0146 Protect Community/Neighborhood Assess How Project Can Be Built Maintain Consistency with Local Protect the Natural Environment Protect Cultural Resources Improve Regional Mobility How Important Are These Items? stage of the evaluation. Thank you. Maintain Air Quality Factor Characteristics Planning

EXAMPLE We want to know how you value the seven evaluation factors listed below. To provide us your opinion, please rate them on the scale of "1" through "100", with the highest rating indicating the item you believe is $\underline{most important}$. Draw a line from the dot (*) following each factor on the left, to the scale on the right, to indicate your opinion. When finished, return your form to a project representative, or by email, or by fax at the addresses listed at the bottom of this form. Your opinions will be used to evaluate the impacts of the Illustrative Alternatives of the Detroit River International Crossing Project. In that process the Detroit River International Crossing Partnership must also consider the project's Purpose and Need Statement (attached). Therefore, a proposed river crossing alternative's international and national importance from economic and travel/transportation (including freight) perspectives may be overriding considerations at every Rating Scale **Detroit River International Crossing Project** 8 S Scoring Form — Evaluation Factors www.partnershipborderstudy.com Hotline: 800.900.2649 Fax: 248.799.0146 Protect Community/Neighborhood Assess How Project Can Be Built Maintain Consistency with Local Protect the Natural Environment Protect Cultural Resources Improve Regional Mobility How Important Are These Items? stage of the evaluation. Thank you. Maintain Air Quality Factor Characteristics Planning

EXAMPLE We want to know how you value the seven evaluation factors listed below. To provide us your opinion, please rate them on the scale of "1" through "100", with the highest rating indicating the item you believe is $\underline{most important}$. Draw a line from the dot (*) following each factor on the left, to the scale on the right, to indicate your opinion. When finished, return your form to a project representative, or by email, or by fax at the addresses listed at the bottom of this form. Your opinions will be used to evaluate the impacts of the Illustrative Alternatives of the Detroit River International Crossing Project. In that process the Detroit River International Crossing Partnership must also consider the project's Purpose and Need Statement (attached). Therefore, Rating Scale a proposed river crossing alternative's international and national importance from economic and travel/transportation (including freight) perspectives may be overriding considerations at every **Detroit River International Crossing Project** 8 Scoring Form — Evaluation Factors www.partnershipborderstudy.com Hotline: 800.900.2649 Fax: 248.799.0146 Protect Community/Neighborhood Assess How Project Can Be Built Maintain Consistency with Local Protect the Natural Environment Protect Cultural Resources Improve Regional Mobility How Important Are These Items? stage of the evaluation. Thank you. Maintain Air Quality Factor Characteristics Planning